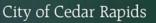


Historic Preservation Commission May 12, 2022

Action Item

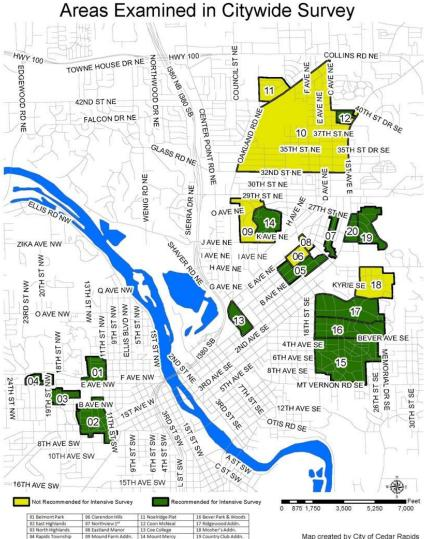
Prioritization of Intensive Survey Areas





2017 Commission Ranking

Areas Recommended for Intensive Survey by 2013 Citywide Survey	Commission Final Ranking	Average of Entire HPC
Coe College Campus (13) (area)	1	4.571428571
Vernon Heights (15)	2	2.428571429
Bever Park and Woods (16)	3	3.142857143
East Highlands (02)	4	4.142857143
Ridgewood Addition (17)	5	4.571428571
Country Club Addition (19)	6	6.571428571
Greene and College First Addition (05)	7	7.857142857
Midway Park Addition (20)	8	8
North Highlands (03)	9	9
Northview First Addition (07)	10	9.714285714
Coon McNeal Development (12)	11	10.85714286
Mount Mercy Campus (14)	12	11
Belmont Park (01)	13	12.14285714
Rapids Township (04)	14	12.71428571



20 Midway Park Addn

15 Vernon Heig

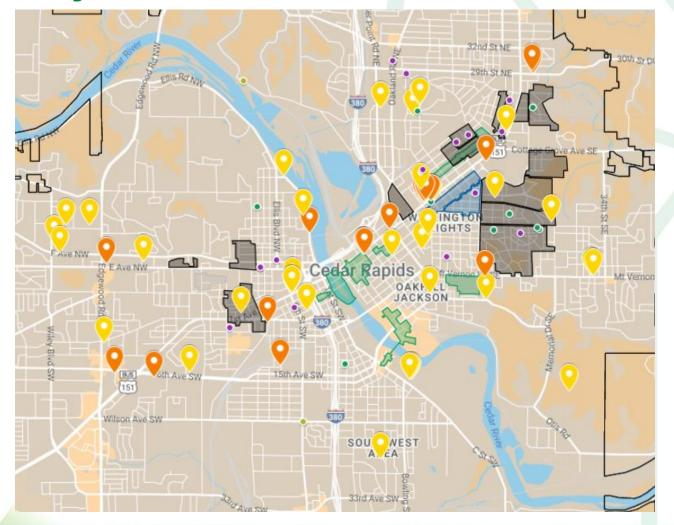
05 Greene and College 10 Kenwood Plat

Map created by City of Cedar Rapids Community Development Department



3/12/2020

Survey Areas and Demolitions





2015 Historic Preservation Plan

- Criteria
 - Areas likely to support Heritage Tourism
 - Those where other neighborhood programs and plans are in development
 - Those identified in the reconnaissance survey as being of special interest



2015 Historic Preservation Plan

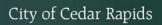
Survey	Priority
Northwest Quadrant	
East Highlands - First Avenue - C Avenue NW (recommend intensive survey for NRHP boundaries)	1
 North Highlands - B Avenue NW - E Avenue NW (recommend intensive survey for NRHP boundaries) 	3
Rapids Township - E Avenue NW (recommend intensive survey for NRHP boundaries)	2
 Belmont Park (Increased boundary, recommend intensive survey for NRHP boundaries) 	4
Northeast Quadrant	
 Greene & College First Addition: including listed B Avenue NE Historic DIstrict (recommend intensive survey for NRHP boundaries relative to listed B Avenue NE historic district) 	3
 Northview First Addition (recommend intensive survey for NRHP boundaries) 	2
 Kenwood Park: Coon-McNeal Development (recommend intensive survey for NRHP boundaries) 	1
Coe Campus College - west section (recommend intensive survey for NRHP boundaries)	4

Survey	Priority
Southeast Quadrant	
 Bever Park Additions and Bever Woods (recommend intensive survey for NRHP boundaries) 	2
 Midway Park and Country Club Heights (recommend intensive survey for NRHP boundaries) 	4
 Ridgewood Addition (recommend intensive survey for NRHP boundaries) 	3
 Country Club Heights Additions (recommend intensive survey) 	1





Demolitions













City of Cedar Rapids









- The City Assessor does not identify these buildings on the summary cards.
- Using aerial imagery
 - Buildings 1 & 2 appear between 1960-1970
 - Building 3 appears in the 1950 image
- The property has not been surveyed



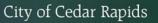
Staff Recommendation

 Staff recommends immediate release of the demolition permits because there is no evidence of historic significance and the structures are poor candidates for local landmarking



Announcement

Country Club Heights Project





Historic Preservation Commission

Staff Liaison:

Jeff Wozencraft Comm. Dev. Planner j.wozencraft@cedar-rapids.org 319.286.5772 Adam Lindenlaub Comm. Dev. Planner a.lindenlaub@cedar-rapids.org 319.286.5064

